

## 2023 Program

2023 Projects Bid to Date (14)
\$22 Million
Projected 2023 Project Letting (58)
\$160 Million



## Projects let to date (2/1/23)

- 2 Paving Projects
- 1 Safety Project
- 8 Bridge Projects
- 3 Districtwide Projects

#### Projects to be advertised

- 17 Paving Projects
- 18 Bridge Projects
- 2 Bicycle & Pedestrian Projects
- 4 Districtwide Projects
- 4 Safety Projects
- 13 Local Projects





# **Crawford County**



## Crawford County Bridge Program

#### **SR 1025-WPB** (ECMS# 117180)

Various locations throughout Crawford County

**Group waterproofing:** Epoxy overlay and silane sealer on 8 structures:

SR 0006 (270') SR 1016 (207')

SR 1025 (265') SR 1033 (74')

SR 1035 (114') SR 2005 (263')

SR 2008 (226') SR 3005 (114')

•Let: 2/16/23

•Est. Cost: \$200K-\$500K

•ANTP: 4/3/23



## Crawford County Paving Program

## SR 1001 & 198-Group 131 (ECMS# 118447)

SR 1001 Park Ave. - From Linden Street

to Baldwin Street in the City of Meadville (1.16 Miles)

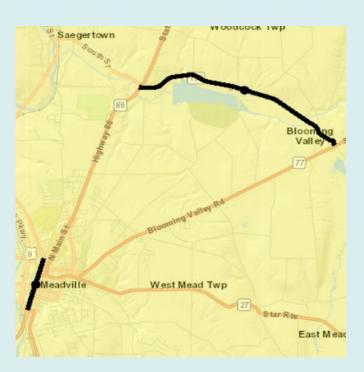
**SR 198** - From State Route 86 (Main Street) to State Route 77 in Woodcock Township and Blooming Valley Borough (1.64 Miles)

**Resurfacing:** 2" mill and fill, base repair, drainage, guide rail, ADA, shoulder backup

•Let: 5/11/23

•Est. Cost: \$1M-\$5M

•ANTP: 6/26/23






## Crawford County Bridge Program

#### **SR 1032-B00** (ECMS# 114138)

Over Shirley Run in Rome Township

\*\*Pilot Project 3D Digital Delivery\*\*



**Replacement:** Integral abutment with spread box beam, upgraded approach roadway, guide rail, and realignment to the tributary

•Let: 5/25/23

•Est. Cost: \$500K-\$1M

•ANTP: 7/10/23





# **ERIE COUNTY**



## **SR6-M01** (ECMS# 90283)

**SR 6** – State Route 6 (Grand Army of the Republic Highway) from State Route 8 (Main Street) at the Kwik Fill to the PennDOT shed located in the Borough of

Union City and Union Township (1.5 miles)

SR 8 - From State Route 6 to State Route 197, and State Route 197 from State Route 8 located in the Borough of Union City (0.26 miles)

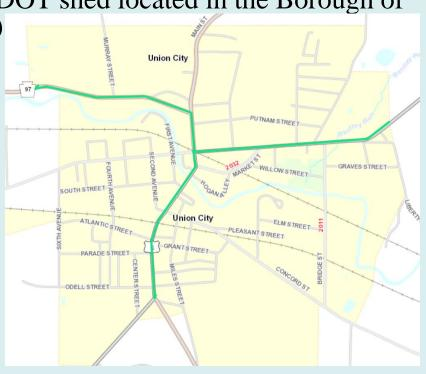
**SR 197** - from State Route 8 to Union City borough line, in the Borough of Union City (0.62 miles)

**Resurfacing:** 2" mill, pave, base repair, drainage, guide rail, ADA

•Let: 3/2/23

•Est. Cost: \$500K-\$1M

•ANTP: 4/17/23





#### **SR 3006-M01** (ECMS# 99753)

From State Route 20 to State Route 215 in Conneaut and Springfield townships (6.74 miles)

Resurfacing: 2" mill and fill, base repair, drainage, guide rail, ADA, tree trimming, shoulder backup

•Let: 3/2/23

•Est. Cost: \$1M-\$5M

•ANTP: 4/17/23



## Erie County Bicycle & Pedestrian Program

#### **SR 4034-A01 Central Bayfront** (ECMS# 108952)

City of Erie



www.Bayfrontparkwayproject.com

•Let: 3/23/23

•Est. Cost: Over \$20M

•ANTP: 5/8/23



#### **SR 20-30M - Ridge Road** (ECMS# 87031)

From Chestnut Street to Imperial Parkway in the Borough of Girard, Springfield and Girard townships (1.17 miles)

**Betterment:** 2" mill, overlay, base repair, ADA, signals, drainage, and signs



•Let: 3/30/23

•Est. Cost: \$1M-\$5M

•ANTP: 5/15/23



#### **SR 20-22M - Ridge Road** (ECMS# 99729)

From Zuck Road to Chestnut Street in the City of Erie and Millcreek Township (2.91 miles)

**Betterment:** ADA curb ramps, sidewalk and traffic signal



•Let: 3/30/23

•Est. Cost: \$1M-\$5M

•ANTP: 5/15/23



## Erie County Safety Improvement Program

#### **SR 4034-S00 Bayfront Parkway** (**ECMS# 110836**)

Port Access Road to East 12th Street in the City of Erie

**Signal Improvements:** coordinated signals, pavement markings and pedestrian facilities.



•Let: 3/30/23

•Est. Cost: \$1M-\$5M

•ANTP: 5/15/23



## Erie County Local Bridge Program

## **Niemeyer Road - (T463) (ECMS# 1180)**

Over LeBoeuf Creek in Waterford Township



**Rehabilitation:** This township bridge is a 78' single span, single lane covered bridge 14.2' in width.

•Let: 3/30/23

•Est. Cost: \$1M-\$5M

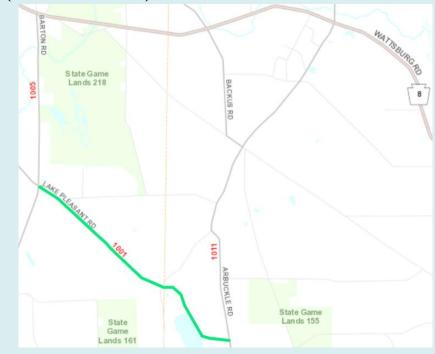
•ANTP: 6/26/23



#### **SR 1001-E31 Lake Pleasant Road** (**ECMS# 118450**)

From Arbuckle Road to State Route 1005 (Barton Road) in Venango and Greene townships (3.12 miles)

**Resurfacing:** 2.5" binder overlay, 2' shoulders, base repair, guide rail, shoulder backup, seal coat



•Let: 4/13/23

•Est. Cost: \$1M-\$5M

•ANTP: 5/29/23



#### **SR 89-231** (ECMS# 109143)

SR 89 – State Route 430 Station Road to State Route 20 (Main Street) in the Borough of North East, North East and Greenfield townships (7.41 miles)

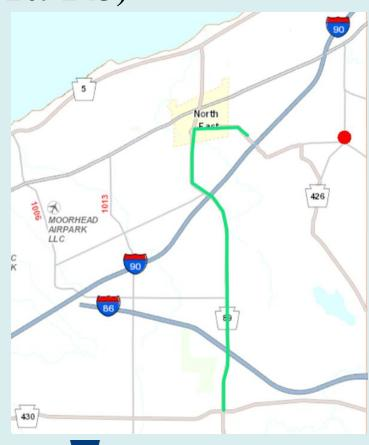
**SR 426** - Grahamville Street/Findley Lake Road from State Route 89 (Lake Street) to North Peabody Road in North East Township. (1.52 miles)

**Resurfacing:** 2" mill, paving, base repair, minor drainage, guide rail, ADA, shoulder backup

•Let: 4/27/23

•Est. Cost: \$1M-\$5M

•ANTP: 6/12/23





## Erie County Local Bicycle & Pedestrian Program

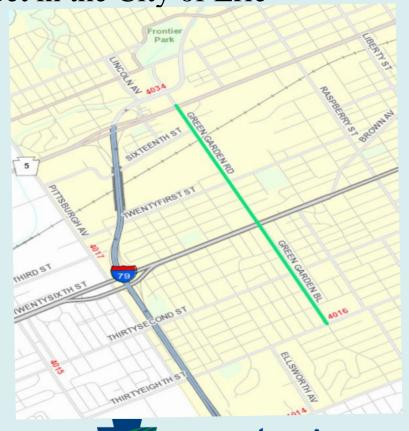
#### Erie Bikeway Loop @ Greengarden (ECMS# 110377)

From 12<sup>th</sup> Street to 38th Street in the City of Erie

Safety Improvement: local bike lane painting and signing

•Let: 4/27/23

•Est. Cost: \$200K-\$500K



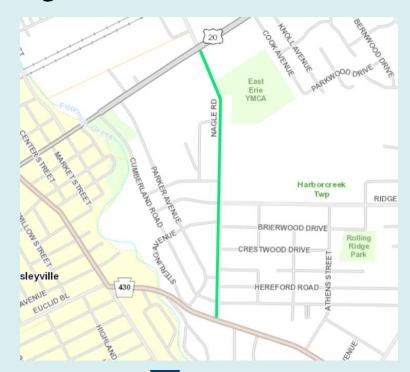


## Erie County Local Paving Program

#### **Nagle Road Federal Aid 2023-2024** (ECMS# 119001)

Local Federal Aid Route Project located in Harborcreek Township for the paving of Nagle Road

**Resurfacing:** milling, paving, and curb ramps



•Let: 4/27/23

•Est. Cost: \$100K-\$500K



## Erie County Local Paving Program

## City of Erie Local Federal Aid 2023-2024 (ECMS# 119003)

Local Federal Aid Route Project located in the City of Erie for the paving of Miller Avenue, Holland Street, East Avenue and Port Access Road



Resurfacing: milling, paving, and curb ramps

•Let: 4/27/23

•Est. Cost: \$100K-\$500K



## Erie County Local Paving Program

# McClelland Avenue Federal Aid 2023-2024 (ECMS# 119002)

Local Federal Aid Route Project located in the City of Erie for the paving of McClelland Avenue from 26th Street to 30th Street

**Resurfacing:** Milling, paving, and curb ramps

•Let: 4/27/23

•Est. Cost: \$100K-\$500K





## Erie County Local Bicycle & Pedestrian Program

#### **Downtown Erie Active Transportation (ECMS# 111428)**

Throughout Erie's Downtown; Encompasses 27 total miles, including 11 miles along the Bayfront Connector Trail and 16 miles within Erie's urban core

#### **Signage & Pedestrian Improvement:**

Install wayfinding signs, pavement markings, ADA curb ramps, sidewalks, and street enhancements to connect multi-modal loops



•Let: 5/11/23

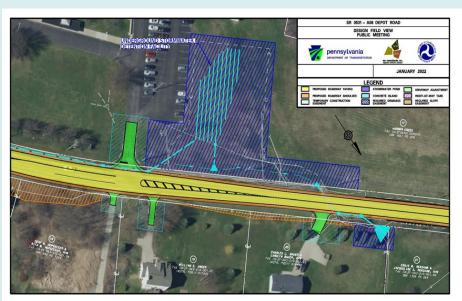
•Est. Cost: \$200K-\$500K

•ANTP: 8/7/23



## **SR 531-A08 Depot Road** (ECMS# 102468)

From I-90 Interchange to McGill Road in Harborcreek Township (1.5 miles)





Resurfacing: Paving, concrete work, and stormwater management

•Let: 7/27/23

•Est. Cost: \$5M-\$10M

•ANTP: 9/11/23



## Erie County Local Bicycle & Pedestrian Program

#### **Union City Borough TASA** (ECMS# 118368)

Along Concord, Bridge and Willow Streets in Union City

#### **Safety Improvement:**

pedestrian sidewalks

•Let: 8/24/23

•Est. Cost: \$500K-\$1M

•ANTP: 11/20/23





## Erie County Local Bicycle & Pedestrian Program

#### Edinboro TASA (ECMS# 111365)

Along State Route 3006 from the edge of the business district to Edinboro University

#### **Safety Improvement:**

pedestrian sidewalks



•Let: 8/24/23

•Est. Cost: \$200K-\$500K

•ANTP: 11/20/23



## Erie County Safety Improvement Program

#### SR 4012/19-TS1&2 (ECMS# 116638)

Safety: Install ITS

#### **DMS** Boards:

SR 4012 Interchange Road eastbound & westbound at I-79 in Millcreek Township

SR 19 Peach Street eastbound & westbound at I-90 in Summit Township



•Let: 9/14/23

•Est. Cost: \$200K-500K

•ANTP: 10/30/23



## Erie County Bridge Program

#### **SR 1004-B04 Wildman Road** (ECMS# 97222)

Over Townley Run in Greenfield Township



**Restoration:** (35') milling, concrete deck repairs, streambed paving, GRS behind both abutments and overlay of existing tar & chip

• Let: 9/28/23

• Est. Cost: \$200K-\$500K

• ANTP: 11/13/23



## Erie County Bridge Program

#### SR 832-B02 Sterrettania Road (ECMS# 47506)

Over I-90 in McKean Township

Rehabilitation: (2-4 bridges)
Rocker bearings are out of tolerance (266')



•Let: 12/7/23

•Est. Cost: \$200K-\$500K

•ANTP: 1/22/24



## Erie County Safety Improvement Program

## **SR 4034-S01 Bayfront Parkway** (ECMS# 118747)

Intersection of State Route 4034 (Bayfront) and Cranberry Street in the City of Erie

#### **Signal Improvements:**

traffic signal to be installed with APS




•Let: 12/7/23

•Est. Cost: \$100K-\$500K

•ANTP: 1/22/24





# **FOREST COUNTY**



## Forest County Bridge Program

#### **SR 36-B01 Col. Drake Highway** (ECMS# 114139)

Over Hunter Run in Tionesta Township

**Bridge Preservation:** replace failing wingwalls and install fish baffles



•Let: 2/16/23

•Est. Cost: \$100K-500K

•ANTP: 4/3/23





# MERCER COUNTY



## Mercer County Bridge Program

#### **SR 2014-B05 Scrubgrass Road** (ECMS# 1823)

Over Cool Spring Creek in Findley Township



**Replacement:** Single span, prestressed, concrete bulb tee-beam on reinforced concrete cantilever abutments bridge, pier removal, guide rail and paving; (135')

• Let: 2/16/23

• Est. Cost: \$1M-\$5M

• ANTP: 4/3/23



## Mercer County Paving Program

#### SR 208-431/2001-M31 (ECMS# 86944)

# SR 208 Grove City Leesburg Road / Center Street

From Lawrence County Line to Pine Road in Springfield Township (6.70 miles)

#### SR 158 – Mercer - New Wilmington Road

From Lawrence County Line to State Route 2002 Leesburg Road in Wilmington Township (1.47 miles)

**Resurfacing:** 2" mill and fill, base repair, minor drainage, guide rail, and shoulder backup

•Let: 3/23/23

•Est. Cost: \$1M-\$5M

•ANTP: 5/8/23

#### SR 2001 New Castle - Mercer Road

From Lawrence County Line to State Route 2002 Leesburg Road in Wilmington Township (1.13 miles)

#### SR 2002 - Leesburg Station Road / Leesburg Road

From SR 158 Mercer - New Wilmington Road to Indian Run Road in Wilmington Township (2.97 miles)

**Resurfacing:** 2.5" binder overlay, base repair, guide rail, shoulder backup, seal coat (DF)



## Mercer County Local Bicycle & Pedestrian

## **Springfield Township Multimodal Trail** (ECMS# 111435)

Construction of a multimodal trail (Phase 2) connecting the Township Municipal building and entrance to Grove City airport



•Let: 5/11/23

•Est. Cost: \$200K-\$500K

•ANTP: 8/7/23



## Mercer County Local Bicycle & Pedestrian

#### Sharpsville 2022 STU Grant - E. High St (ECMS# 119221)

City of Hermitage and Borough of Sharpsville on Kelly Road, Mercer Avenue connecting to High Street

Enhancements: paving, base repairs, stormwater, bicycle path, pavement markings and signs

•Let: 5/11/23

•Est. Cost: \$100K-\$500K

•ANTP: 8/7/23



# Mercer County Local Bicycle & Pedestrian

# Hermitage 2022 STU Grant - Kelly Road (ECMS# 119222)

City of Hermitage and Borough of Sharpsville on Kelly Road, Mercer Avenue connecting to High Street

**Enhancements:** pavement, base repair, stormwater, bicycle path, pavement markings and signs

•Let: 5/11/23

•Est. Cost: \$500K-\$1M

•ANTP: 8/7/23



# Mercer County Paving Program

### **SR 18-24M** (ECMS# 114013)

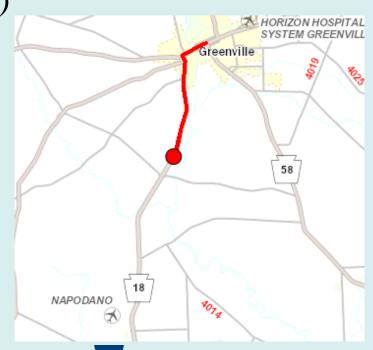
From the 4 lanes at State Route 358 North to State Route 846 (Orangeville Road) in West Salem Township and Greenville Borough (1.5 miles)

**Betterment:** milling, overlay, base repair, ADA, curb ramps, sidewalk and drainage

•Let: 6/8/23

•Est. Cost: \$1M-\$5M

•ANTP: 7/24/23





### **SR 19-B07 Perry Highway** (ECMS# 84914)

Over Johnson Run in Springfield Township

**Replacement:** half width construction, temporary signals and guiderail (50')



•Let: 7/14/23

•Est. Cost: \$1M-\$5M

•ANTP: 8/28/23



# Crawford/Mercer Safety Improvement Program

### SR 79-TS1 / SR 6-TS2 (ECMS# 116591)

Safety: Install ITS

#### **DMS Boards**:

**SR 6 @ I-79 -** northbound & southbound at Exit 147 in Vernon Township, Crawford County

SR 208 Leesburg Grove City Road @ I-79 - eastbound & westbound at Exit 113 in Springfield Township, Mercer County

•Let: 7/13/23

•Est. Cost: \$200K-500K

•ANTP: 8/28/23



pennsylvania

# Mercer County Paving Program

### **SR 322-01M** (ECMS# 114012)

From Venango County Line to the Crawford County Line in French Creek Township (1.0 mile)

Betterment: milling, paving, guiderail, drainage, concrete paving of the bottom of a large metal cross pipe and rock apron installation, and slip lining a large concrete cross pipe with the installation of a rock energy dissipater at the pipe outlet.

Cochranton

THE FARM

Utica



•Let: 9/14/23

•Est. Cost: \$1M-\$5M

•ANTP: 10/30/23

# Mercer County Paving Program

### SR 18-23M / SR 18-S04 (ECMS# 109773)

**Realignment:** State Route 18/State Route 58 (College Avenue) & State Route 18 (Packard Avenue) intersection with pedestrian improvements and relocation of historic stone wall next to Thiel College in the City of Greenville. Replacement of signals and turning radii improvements at the intersections of State Route 18/State Route 358 (Main Street) and State Route 18 (Clarksville Street) with signal coordination continuing to the intersection of Main Street and Mercer Avenue in the City of Greenville

• Let: 10/5/23

• Est. Cost: \$5M-\$10M

• ANTP: 11/20/23





### SR 58-B14 Main Street Bridge (ECMS# 58003)

Over Wolf Creek in Grove City Borough



Superstructure Replacement: existing spread box beam with minor approach roadway work under half-width construction. (134')

•Let: 10/5/23

•Est. Cost: \$1M-\$5M

•ANTP: 11/20/23



### **SR 62-B01 Franklin Road** (ECMS# 58052)

Over I-79 in Jackson Township

#### **Rehabilitation:**

half width construction, (326')



•Let: 11/2/23

•Est. Cost: \$1M-\$5M

•ANTP: 12/18/23



# Mercer County Bicycle & Pedestrian Program

### **SR 3008-A03 State Street** (ECMS# 109077)

From Hermitage Road (State Route 18) to Hermitage/Sharon Limit in the City of Hermitage

Safety Improvement: construction of sidewalks and drive adjustments to create pedestrian accessible routes along State Street

•Let: 11/2/23

•Est. Cost: \$1M-\$5M

•ANTP: 12/18/23



# SR 4021-B05 (Beatty School Road) Creek Road Bridge (ECMS# 58096)

Over Morrison Run in Perry Township

Superstructure
Replacement: new
concrete deck, parapets
waterproof membrane and
an asphalt overlay (35')



•Let: 11/2/23

•Est. Cost: \$500K-\$1M

•ANTP: 12/18/23



### **SR 2103-B00 Millbrook Road (ECMS# 88480)**

Over I-79 in Jackson Township



**Preservation:** concrete deck, tying the deck together at the piers to make a continuous structure, repairs pre-stressed concrete box beams, and repair deteriorated concrete, milling, and paving (232'-5 spans)

•Let: 12/7/23

•Est. Cost: \$500K-\$1M

•ANTP: 1/22/24



### **SR 62-B08 Franklin Road** (ECMS# 88488)

Over Fox Run in Jackson Township

Replacement: integral abutments behind existing abutments, milling and paving (29')



•Let: 12/14/23

•Est. Cost: \$1M-\$5M

•ANTP: 1/29/24





Venango County

pennsylvania


**DEPARTMENT OF TRANSPORTATION** 

# Venango County Bridge Program

### **SR 208-B05 Mercer Street** (ECMS# 116865)

Over an untitled tributary to Scrubgrass Creek in Clintonville Borough

**Replacement:** widening, drainage and guiderail



•Let: 3/2/23

•Est. Cost: \$500K-\$1M

•ANTP: 4/17/23



# Venango County Bridge Program

# Fisherman's Cove T-370 (ECMS# 78465)

Over Victory Run in Victory Township


#### **Bridge Replacement:**

full structure removal and replacement (85')

•Let: 3/30/23

•Est. Cost: \$500K-\$3M

•ANTP: 6/26/23





# Venango County Paving Program

### **SR 427-05M** (ECMS# 98524)

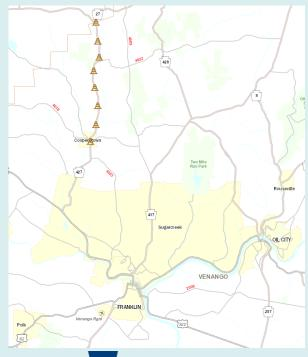
From Factory Road in Cooperstown Borough to Deeter Road (T-641) at the Crawford County Line in Plum and Jackson townships

**Betterment:** drainage, signage, guiderail, milling and paving (6.3 miles)

•Let: 4/13/23

•Est. Cost: \$5M-\$10M

•ANTP: 5/29/23





# Venango County Paving Program

### SR 2006-531/ SR 3025-V31 (ECMS# 118458)

#### SR 2006 - State Road

State Route 257 (Salina Road) to State Route 2015 (Hill City Road)

**Resurfacing:** 2" mill and fill, base repair, binder, seal coat (Contractor) and tree trimming (3.26 miles)

#### SR 2013 - Rockland Cranberry Road

East Sandy Creek Bridge to US 322 (Twenty-Eighth Division Highway)

**Resurfacing:** 2.5" binder overlay, base repair, minor drainage, guide rail, shoulder backup, seal coat (Contractor) (2.62 miles)

#### SR 3025 - Deep Hollow Rd.

US 322 (Twenty-Eighth Division Highway) to State Route 2006 (Bredinsburg Road)

**Resurfacing:** 2.5" binder overlay, base repair, guide rail, shoulder backup, seal coat (Contractor) (4.18 miles)

- Let: 4/27/23
- Est. Cost: \$1M-5M
- ANTP: 6/12/23



# Venango County Local Bridge Program

### State Street - Veteran's Bridge (ECMS# 115570)

Over Allegheny River in the Borough of Oil City



**Bridge Rehabilitation:** hydro-demo, latex overlay, concrete barrier, jacking of superstructure for bearing and pedestal repair/replacement, clean and paint beam ends, replace deck joints, substructure repairs, drainage, new LED lighting. (1,012')

•Let: 5/11/23

•Est. Cost: \$1M-\$5M

•ANTP: 6/26/23



# Venango County Bridge Program

### SR 8-B13/ SR 8-B14 (ECMS# 88510)

State Route 8 (William Flinn Highway/Main Street) Bridge over Cherrytree Run in the Borough of Rouseville (40') and the Rynd Farm Bridge over Oil Creek in Cornplanter Township (203')

**Restoration:** Removal of an epoxy overlay and the placement of a polyester polymer concrete overlay on the bridge deck and approach slabs. Work is to be done under flaggers.

•Let: 5/25/23

•Est. Cost: \$500K-\$1M

•ANTP: 7/10/23



# Venango County Bridge Program

### **SR 3023-B00 Waterloo Road** (ECMS# 1979)

Over Mill Creek in Utica Borough

Replacement: prestressed concrete spread box beam bridge on integral abutments (80')



•Let: 12/14/23

•Est. Cost: \$500K-\$1M

•ANTP: 1/29/24





# **Warren County**



# Warren County Paving/Bridge Program

### **SR 62-631/ SR 62-B09 Main Street**

(ECMS# 58300/115252)

Over Lenhart Run in Pleasant Township

#### Replacement/Resurfacing:

box culvert (20'), shoulder widening, drainage, guide rail, pavement markings, 2" mill and fill, base repair, tree trimming, and shoulder backup (4.01 miles)



•Let: 4/13/2023

•Est. Cost: \$1M-\$5M

•ANTP: 5/29/2022



# Warren County Paving Program

### SR 6-M01 & 3022-M01 (ECMS# 100521)

<u>US 6 (Grand Army of the Republic Highway)</u> - from Pittsfield to Mead Run; Pittsfield and Brokenstraw Townships; (1.24 miles) 2" Mill and Fill, Base Repair, Drainage, Guide Rail, Shoulder Backup

PA 27 - from US 6 (Youngsville) to Matthews Run; Brokenstraw Township and the Borough of Youngsville: 0460/0000-0470/3686 (1.17 miles) 2" Mill and Fill, Base Repair, Drainage, Guide Rail, ADA, Shoulder Backup

**SR 3022** - (East Main St./National Forge Rd.) from the Youngsville Borough line to US 62; Brokenstraw Township (2.97 miles) 2" Mill and Fill, 2' Shoulders (SEG 50-80), Base Repair, Drainage, Guide Rail, ADA, Shoulder Backup

•Let: 4/13/23

•Est. Cost: \$3-\$6M

•ANTP: 5/29/23



# Warren County Paving Program

# SR 6-28M / SR 6-B18 Grand Army of the Republic Highway (ECMS#109626)

From Yankee Bush Road to Main Avenue in Pleasant and Conewango townships, and the City of Warren

**Betterment:** milling, overlay, drainage, guiderail, signals, ADA ramps, pavement markings, and signs (3.78 Miles)

**Preservation:** Three structures over Morse Run (28'), Allegheny & Eastern Railroad (187') & Allegheny River (518'). These bridges will be milled, tied together, shotcrete, hydro-demo, latex, strip seal, barrier, update anti-icing system, membrane and overlay

•Let: 5/11/23

•Est. Cost: \$5M-\$10M

•ANTP: 6/26/23



# Warren County Bridge Program

### SR 59-B07 James Morrison Bridge (ECMS#110818)

Over the Allegheny Reservoir in Mead Township



**Rehabilitation:** jacking of the bridge superstructure to fix tipped rocker bearings (1813')

•Let: 12/7/23

•Est. Cost: \$500K-\$1M

•ANTP: 1/22/24



### **District Wide Contracts**

### **District Wide Drilling (ECMS# 118789)**

Crawford, Erie, Forest, Warren, Mercer and Venango Counties

for drilling, core boring, geotechnical investigations and other miscellaneous construction



•Let: 2/16/23

•Est. Cost: \$50K-\$100K

•ANTP: 4/3/23



### **District Wide Contracts**

### 90-M01 Interstate Crack Sealing 2023 (ECMS# 119438)

Erie, Mercer, and Venango counties

**Preservation:** Erie (I-90, I-79, I-86),

Mercer (I-80) and Venango

County(I-80) (92.8 segment miles)



·Let: 2/16/23

•Est. Cost: \$100K-\$500K

•ANTP: 4/3/23



### **District Wide Contracts**

### **2023 Northwest RPM** (ECMS# 114186)

Crawford, Erie, Forest, Warren, Mercer and Venango Counties

Safety Improvement: replacing and repairing current pavement markings with reflective pavement markers



•Let: 3/2/23

•Est. Cost: \$100K-\$500K

•ANTP: 4/17/23



# Potential Project

### Ohl Street Bridge (ECMS# 78465)

Over Shenango River in the Borough of Greenville

#### **Removal:**

structure removal (250')



Potential Let: 6/8/23

•Est. Cost: \$500K-\$1M

•ANTP: 9/4/23



# Potential Project

### Millcreek ADA Ramps (ECMS# 94722)

Various Routes in Millcreek Township

Updates and Construction of American with Disabilities Act (ADA)

Curb cuts.

•Potential Let: 12/7/2023

•Est. Cost: \$50K-\$500K

•ANTP: 1/22/2024

